

STANDARD OPERATING PROCEDURES (SOP) DOCUMENT NUMBER: HKVACC-SOP004-R1 ORIGINAL DATE ISSUED: 22 JUN 2015 REVISION: 1

SUBJECT: Hong Kong Terminal Airspace Standard Operating Procedures

EFFECTIVE DATE: 5 AUG 2018

SCOPE: Outlines standard techniques for VATSIM online ATC service in Hong Kong Approach and Departure positions in the Hong Kong Terminal Airspace



Contents

1.	PURPOSE	3
2.	ROLES AND RESPONSIBILITIES	3
3.	DISTRIBUTION	3
4.	BACKGROUND	3
5.	AIRSPACE	4
6.	GENERAL INFORMATION	8
7.	DEPARTURE PROCEDURES	. 10
8.	ARRIVAL PROCEDURES	. 12
APF	PENDIX A: REFERENCE GUIDE FOR VHHH STAR ROUTES	. 17
APF	PENDIX B: REFERENCE GUIDE FOR VMMC STAR ROUTES	. 18
REC	CORD OF REVISION	. 19



1. PURPOSE

1.1. This Standard Operating Procedure (SOP) sets forth the procedures for all controllers providing terminal airspace air traffic control service in the Hong Kong Terminal Airspace (TMA) to improve communication, techniques, and to distinguish procedures that are specific to the online environment.

2. ROLES AND RESPONSIBILITIES

2.1. The Office of Primary Responsibility (OPR) for this SOP is the team under the supervision of Manager (Standards and Publications). This SOP shall be maintained, revised, updated or cancelled by the Manager (Standards and Publications). Any suggestions for modification / amendment to this SOP should be sent to the Manager (Standards and Publications) for review.

3. DISTRIBUTION

3.1. This SOP is intended for controllers staffing ATC positions in the Hong Kong TMA, as well as other controllers who interface with Hong Kong TMA controllers.

4. BACKGROUND

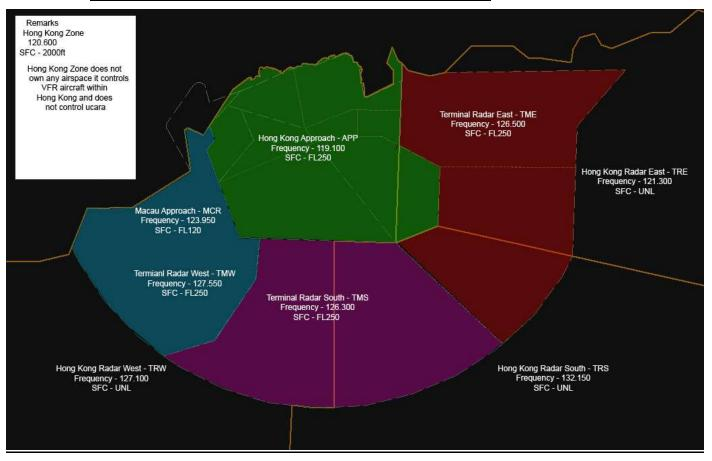
4.1. Over time, it has been observed that a written standard procedure is helpful to Hong Kong TMA controllers due to the vast knowledge required to control within this complex airspace. Due to operational differences between this online environment on VATSIM and that in the real world, it is also necessary to defines procedures that are specific to the online environment.

Subject: Hong Kong Terminal Airspace Standard Operating Procedures



5. AIRSPACE

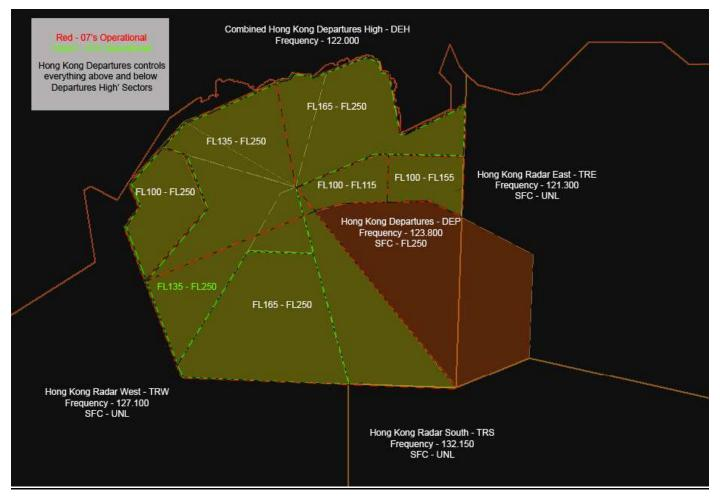
5.1. Sectors of Hong Kong Approach and Departure Positions



Hong Kong Virtual Area Control Centre (HKVACC) Virtual Air Traffic Simulation Network (VATSIM) Effective: 5 AUG 2018



Doc No.: HKVACC-SOP004-R1 Subject: Hong Kong Terminal Airspace Standard Operating Procedures



5.2. FREQUENCIES

5.2.1. The following frequencies, text call sign and voice call sign shall be used at all times. Frequencies other than listed may not be used. (Refer to AIP ENR 2.1)

POSITION	TEXT CALL SIGN	VOICE CALL SIGN	FREQUENCY
Hong Kong Approach	VHHH_APP	"Hong Kong Approach"	119.100
Hong Kong Departure	VHHH_DEP	"Hong Kong Departure"	123.800
Hong Kong Departure (High)	VHHH_H_DEP	"Hong Kong Departure"	122.00
Hong Kong Director	VHHH_F_APP	"Hong Kong Director"	119.500
Hong Kong Precision	VHHH_P_APP	"Hong Kong Precision"	133.700
Hong Kong Radar (Terminal Radar East)	VHHH_E_APP*	"Hong Kong Radar"	126.500
Hong Kong Radar (Terminal Radar South)	VHHH_S_APP*	"Hong Kong Radar"	126.300
Hong Kong Radar (Terminal Radar West)	VHHH_W_APP*	"Hong Kong Radar"	127.550
Hong Kong Radar (Macau Sector)	VMMC_APP	"Macau Approach"	123.950
Hong Kong Zone Control	VHHH_Z_APP	"Hong Kong Zone"	120.600

* Although these positions are designated as Hong Kong Radar according to the Hong Kong AIP, in order to allow S3 controllers to control these terminal airspace positions, the APP text call signs shall be used.

Page 5 of 19 ©2015 Hong Kong VACC of VATSIM. All materials contained herein are intended for the exclusive use of flight simulation. Do not use for real world navigation. VATSIM or Hong Kong VACC is not affiliated with any real world aviation authority http://hkvacc.org



5.3. SECTORISATION

- 5.3.1. When only one TMA controller is online, such controller shall use the <u>VHHH_APP</u> and <u>frequency **119.100**</u> to log in. Coverage will be the entire terminal airspace with all terminal airspace (SFC-FL250) shown in Figure 5.1.
- 5.3.2. When two or more controllers covering the terminal airspace are online, depending on the current and upcoming traffic flow, those controllers shall coordinate and decide on the sectorisation of the airspace. The following are examples of sectorisation methods:
 - 5.3.2.1. When there are one APP controller and one DEP controller, the APP controller shall use the VHHH_APP callsign and frequency 119.100. The DEP controller shall use the VHHH_DEP callsign and frequency 123.800. In such case, VHHH_APP covers all arrival aircraft within the terminal airspace, and VHHH_DEP covers all departure traffic within the terminal airspace.
 - 5.3.2.2. When the majority of the traffic is arrival aircraft and there are two APP controllers, one controller shall take VHHH_APP (119.100) and the other shall take one of the Terminal Radar positions (i.e. VHHH_E_APP, VHHH_S_APP or VHHH_W_APP) depending on the traffic flow. In such case, the Terminal Radar controller shall be responsible for departing and arrival traffic within ALL Terminal Radar sectors. VHHH_APP in such case shall be responsible for traffic within the "DEP/APP" airspace indicated in Figure 5.1. Handoff of traffic shall base upon the sector boundary.
- 5.3.3. Other sectorisation methods are possible and shall be arranged through prior coordination.

5.4. HONG KONG ZONE CONTROL

- 5.4.1. VHHH_Z_APP (Hong Kong Zone Control) is a position that controls VFR traffic up to 9000ft. The APP text call sign designator is used due to radar control nature of the position requirement a controller rating of S3 or above. Practically, this is not an Approach positions and does not control IFR traffic within the terminal airspace. Controllers and pilots shall not confuse this position with other positions within the terminal airspace.
- 5.4.2. When VHHH_Z_APP is not online, VHHH_APP or another controller controlling the DEP/APP airspace (green colour) in Figure 5.1 shall be responsible for the VHHH_Z_APP position.

5.5. HONG KONG DEPARTURES HIGH

- 5.5.1. When VHHH_H_DEP is not online, VHHH_DEP or another controller controlling the DEP/APP airspace (green colour) in Figure 5.1 shall be responsible for the VHHH_H_DEP position.
- 5.5.2. VHHH_H_DEP (Hong Kong Departures) can have 2 sector splits one for 25's and one for 07's. In the second diagram shown in Figure 5.1 this displays **Red** lines for 07(s) operation and **Green** for 25(s).



5.6. TOP-DOWN COVERAGE

- 5.6.1. When no aerodrome ATC is available at airfields within Hong Kong FIR, the controller online responsible for Hong Kong Approach/Departure shall provide aerodrome ATC to all **controlled airfields (VHHH, VMMC and VHHX),** except Shek Kong Airfield (VHSK).
- 5.6.2. Controllers shall refer to HKVACC-SOP006 document for procedures related to Hong Kong Zone position.



6. GENERAL INFORMATION

6.1. PRIOR TO CONNECTION

- 6.1.1. Prior to each connection, Hong Kong TMA controllers shall check the weather information at each aerodrome and, if coverage for aerodrome positions is necessary, determine the runway(s)-in-use at the relevant aerodromes.
- 6.1.2. Hong Kong TMA controllers shall make use of the Hong Kong VACC Discord channel to coordinate with aerodrome controller(s) and Hong Kong Radar controller(s) if they are also online. When other TMA controllers are also online, the controller shall also make use of the Discord channel to arrange sectorisation of the positions. In addition, TMA controllers shall also check if other TMA controllers are already online. If so, arrangement of sectorisation shall be made prior to connection.
- 6.1.3. Hong Kong TMA controllers shall be **familiar with all SIDs**, **STARs and IAPs into the three major aerodromes (VHHH, VMMC and VHHX)** prior to connection. They should also be familiar with the airspace floors and ceilings of their respective positions (see Figure 5.1). If needed, they should have all the SID/STAR guides ready prior to connection.

6.2. RADAR VECTORS

- 6.2.1. When departing aircraft is unable to follow SID, the departure controller shall provide radar vectors to such aircraft. Radar vector departure shall be coordinated with aerodrome controllers so that the **proper initial climb altitude** and **heading** after departure is communicated to the aircraft prior to take-off.
- 6.2.2. If an arrival aircraft is unable to follow STAR and/or published IAP, approach controllers shall provide radar vectors to such aircraft. In the case of aircraft unable to follow certain published ILS approaches, the approach controller may provide radar vectors to the final leg to intercept the localizer.
- 6.2.3. As a general practice, when providing radar vectors, controllers shall picture on the radar screen and predict whether the heading change and/or altitude change may cause potential conflict. A good rule of thumb is to provide radar vectors that follow closely the routes of the SID/STAR that the aircraft would be using if it was capable of doing so.
- 6.2.4. When initiating radar vectors, controllers shall state the intention of providing radar vectors. For example: *"UNITED 869, TURN LEFT HEADING 250, <u>RADAR VECTORS TO ILS RUNWAY 07 LEFT</u> <u>APPROACH</u>"
 <i>"OASIS 205, FLY HEADING 020, <u>DUE TO TRAFFIC</u>."*
- 6.2.5. It is common for pilots on VATSIM to deviate from the assigned route or not being able to immediately execute the instruction from a controller. If the deviation may cause potential



conflict with other traffic in vicinity, radar vectors shall be provided to avoid such conflict.

6.2.6. Phraseologies: (Reference: ICAO Doc 4444, Chapter 12)

Phraseology:

General assignment of heading:

TMA Controller: (Callsign) FLY HEADING (three-digit heading); or,

(Callsign) TURN LEFT (or RIGHT) HEADING (three-digit heading) [REASON IF NEEDED]

Examples:

VHHH_APP: DRAGON 908, FLY HEADING 210 DUE TO TRAFFIC.

VHHH_APP: OASIS 801, TURN LEFT HEADING 250 FOR SPACING.

Phraseology:

Holding Manoeuvres:

TMA Controller: (Callsign) **ORBIT LEFT** (or **RIGHT**) **[REASON IF NEEDED]**; or, (Callsign) **MAKE A THREE SIXTY TURN LEFT** (or **RIGHT**).

TMA Controller: (Callsign) STOP TURN NOW.

Examples:

VHHH_APP: AMERICAN 137, ORBIT LEFT FOR SPACING.

Phraseology:

No change of heading:

TMA Controller: (Callsign) **CONTINUE HEADING** (three-digit heading); or, (Callsign) **CONTINUE CURRENT HEADING**.

Examples:

VHHH_APP: OASIS 401, CONTINUE HEADING 250.

Phraseology:

Termination of Radar-vectoring:

TMA Controller: (Callsign) (instruction), RESUME OWN NAVIGATION.

Examples:

VHHH_APP: AMERICAN 137, TRACK DIRECT OCEAN, RESUME OWN NAVIGATION.

Phraseology:

Assigning a heading after a certain waypoint:

TMA Controller: (Callsign) LEAVE (waypoint) HEADING (three-digit heading); or,

(Callsign) AFTER (waypoint), (heading instruction).

Examples:

VHHH_APP: OASIS 401, LEAVE TANGO-DELTA HEADING 270.

©2015 Hong Kong VACC of VATSIM. All materials contained herein are intended for the exclusive use of flight simulation. Do not use for real world navigation. VATSIM or Hong Kong VACC is not affiliated with any real world aviation authority http://hkvacc.org



7. DEPARTURE PROCEDURES

7.1. RADAR CONTROL OF DEPARTURE AIRCRAFT

- 7.1.1. All RNAV-capable aircraft shall be assigned and shall follow a Standard Instrument Departure (SID) after takeoff.
- 7.1.2. Departure controller shall refer to the Hong Kong AIP, Macau AIP and Appendix A in HKVACC-SOP001, HKVACC-SOP002, HKVACC-SOP003 documents for a list of all available SIDs at major aerodromes within Hong Kong FIR and their corresponding transition routes.
- 7.1.3. TMA controllers shall note that most aircraft on the network may not be able to follow historical SIDs for **VHHX** as those procedures may not be present in their flight computers. If such is the case, controllers shall provide radar vectors for departure instead.
- 7.1.4. A diagram of all departure routes of VHHH can be found in Hong Kong AIP, AD2-85.
- 7.1.5. Once departure aircraft is airborne and has contacted the TMA controllers, it shall be radar identified. An altitude check shall be performed prior to radar identification by checking the altitude reported by the pilot against the displayed altitude on the radar. Such aircraft should be climbing or maintain the assigned initial climb altitude until a higher altitude is assigned.

Phraseology:

VHHH_DEP: (Callsign) SAY PASSING ALTITUDE.Pilot: (Indicated altitude) (Callsign).VHHH_DEP: (Callsign) RADAR IDENTIFIED.

Example 1: VHHH_DEP: CATHAY 401, HONG KONG DEPARTURE, SAY PASSING ALTITUDE. CPA401: 1500 FEET, CATHAY 401. VHHH_DEP: CATHAY 401. IDENTIFIED.

- 7.1.6. When assigning the next altitude for departing aircraft from **RWY07L/R** of **VHHH**, the TMA controller must consider whether it would cause potential conflict to aircraft on ABBEY3A arrival between **TUNG LONG VOR/DME (TD)** and **GUAVA**, particularly during major events. Controllers shall provide adequate vertical separation as required. Only provide speed control and/or radar vectors separation if absolutely required.
- 7.1.7. If the cruising altitude of a departing aircraft is higher than to the ceiling of the position of the TMA controller (which is true for most jet flights), temporary climb altitude may be assigned to the ceiling of the TMA controller when it is safe to do so or when there is no other traffic in vicinity. Controllers shall not assign an altitude outside of their airspace. An exception to this



is when the departing aircraft is transiting through the waypoint **BEKOL**. In which case, the TMA controller shall assign the handoff altitude specified in the LOA between Hong Kong FIR and Guangzhou FIR (document no.: ZGZUVHHK-LOA).

For example, when there is only VHHH_APP present, the APP controller may not assign any altitude above FL250 to departure aircraft as it is outside of his/her airspace.

- 7.1.8. TMA controllers shall be aware of the slower-than-normal climb rate of long-haul aircraft. These aircraft usually climb slower due to heavy weight and may have constraint on the range of speed at which they are able to fly. Controllers shall avoid assigning vertical speed or horizontal speed restriction on these aircraft unless it is absolutely necessary.
- 7.1.9. TMA controllers shall always follow the separation minima recommended in ICAO Doc 4444, Section 5.6 when controlling departure aircraft.

7.2. HANDOFF BETWEEN TMA CONTROLLERS AND TO HONG KONG RADAR

- 7.2.1. When the departing aircraft approaches the ceiling of the position of the TMA controller, handoff shall be initiated unless it is deemed unsafe or special arrangement with other TMA controllers has been made.
- 7.2.2. Controller shall use the handoff function (i.e. F3 & F4 buttons-Refer to radar client manuals) to properly handoff an aircraft. Pilots shall be instructed to change frequency **AFTER** the receiving controller has accepted the aircraft.
- 7.2.3. As a good practice, in a situation where there is no other aircraft in vicinity, the TMA controller shall initiate the handoff prior to the aircraft reaching the ceiling of the position of the TMA controller. Doing so can ensure that the aircraft can have an uninterrupted climbing without making any unnecessary stop at an intermediate altitude.



Subject: Hong Kong Terminal Airspace Standard Operating Procedures

8. ARRIVAL PROCEDURES

8.1. RADAR CONTROL OF ARRIVAL AIRCRAFT

- 8.1.1. Once an arrival aircraft is handed off from Hong Kong Radar, the Terminal Radar controller shall check if the arrival aircraft has been assigned a STAR by the Hong Kong Radar controller. One way to check is through the flight plan route of the aircraft. If the aircraft has not been assigned a STAR, the Terminal Radar controller shall instruct the aircraft to expect the appropriate STAR according the current arrival runway-in-use. Controllers shall also assign an arrival runway and an IAP (e.g. ILS, RNP, LLZ etc.). If applicable, clear the aircraft for descend according altitude described in the STAR charts and inform the aircraft its arrival runway.
- 8.1.2. Once the TMA controller has assigned a STAR and/or landing runway to an arrival aircraft, he/she shall amend the flight plan accordingly. The STAR and landing runway shall be added to the end of the flight plan route following the initial fix of the STAR:

For example: ABBEY3A/07 R	2				
CHALI3A/34	-				
	Flight Plan	- CPA401 ((Name unknown)		x
	Callsign:	CPA401	A/C Type: H/B77W/Q	Flight Rules: IFR 💌	Amend Plan
	Depart:	RCTP	Arrive: VHHH	Alternate: VMMC	Refresh Plan
	Cruise Alt:	32000	Scratchpad:	Squawk: 5201	Assign Squawk
	Route:	AJ1M MKG	A1 ELATO V521 ABBEY ABBE	Y3A/07L	*
	Plot				Ψ.
	Remarks:				* *

(STAR number)/(runway)

Figure 8.1: Example of adding STAR and landing runway to a flight plan.

Phraseology:

TMA Controller: (Callsign) EXPECT (STAR procedure), RUNWAY (runway)*.

TMA Controller: (Callsign) DESCEND TO REACH (altitude/flight level) BY (waypoint), or; (Callsign) **DESCEND TO** (altitude/flight level), **REACH BY** (waypoint).

When assigning an lower altitude without a waypoint reference, TMA Controller: (Callsign) DESCEND TO (altitude/flight level).

Example 1:

VHHH E APP: AMERICAN 137, HONG KONG RADAR, IDENTIFIED. EXPECT ABBEY3A ARRIVAL. RUNWAY 07L.

AAL137: EXPECT ABBEY3A ARRIVAL, RUNWAY 07L, AMERICAN 137.

VHHH E APP: AMERICAN 137. DESCEND TO REACH FL130, REACH BY MUSEL.

AAL137: DESCEND TO REACH FL130, REACH BY MUSEL, AMERICAN 137.



8.1.3. TMA controller shall note that all STARs into VHHH, except those whose numbers end with 1G (e.g. CANTO1G, ABBEY1G etc.), lead aircraft to the IAF of an ILS approach. Within the charts of these STAR procedures, it is specified that aircraft shall expect ILS approach for arrival. Therefore, when assigning arrival runway while using these STAR procedures, it is not necessary to state "expect ILS approach". For STAR procedures ending with 1G, controllers shall state the specific RNP the pilot shall expect for arrival *For example,* "OASIS 201, EXPECT CANTO1G ARRIVAL, RNP X RUNWAY 25R APPROACH. DESECND TO REACH FL130 BY CANTO."

"OASIS 201, EXPECT CANTO2A ARRIVAL. RUNWAY 07L. DESCEND TO REACH FL130 by MURRY."

- 8.1.4. In addition to 8.1.3, for arrival into VHHH, controller shall assign an STAR that leads to ILS approach of the active arrival runway. If a pilot has filed in the flight plan route that a STAR ending with 1G is requested, the controller shall confirm the request with the pilot prior to providing STAR clearance.
 For example, *"HONG KONG SHUTTLE 801, VERIFY REQUESTING RNAV RNP APPROACH."*
- 8.1.5. For arrivals into VMMC airport, controllers may use the phraseology "**DESCEND TO** *** via *** **ARRIVAL**" to provide STAR clearance and clearance to descend to a specific alititude indicated on the STAR chart.
- 8.1.6. TMA controller shall pay close attention the descend rate of arrival aircraft flying the same track, as often times different aircraft have different descend rate and speed. Controllers shall provide vertical separation or speed control as needed. Unless absolutely necessary, controllers shall avoid holding or orbiting within TMA airspace.
- 8.1.7. As a good practice, TMA controllers should start sequencing arrival aircraft into landing order by providing proper spacing. This is particularly true during major events when arrival aircraft are coming from one direction. Establishing such spacing as early as possible can prevent unnecessary radar-vectoring later on when arrival aircraft are too close together for landing.
- 8.1.8. Before an arrival aircraft reaches the initial waypoint of a STAR, the TMA controller shall provide STAR clearance with the following phraseology.



Phraseology:

STAR Clearance:

TMA Controller: (Callsign) CLEAR (STAR number) ARRIVAL.

Examples:

VHHH_APP: AMERICAN 137, CLEAR ABBEY3A ARRIVAL.

- 8.1.9. Before arrival aircraft descend below Transition Level (TL), TMA controller shall ensure that the arrival aircraft has received the latest ATIS or the current QNH number.
- 8.1.10. For VHHH and VMMC airports, a list of all STAR are listed in Appendix A and Appendix B of this document. TMA controllers shall pay particular attention to the descend altitude(s) and the corresponding waypoints. Controllers shall always use these waypoints to provide descend instructions to arrival aircraft.

8.2. INSTRUMENT APPROACH PROCEUDRES (IAP)

- 8.2.1. TMA controllers shall be aware of the corresponding IAP(s) of each STAR and their **Initial Approach Fix (IAF)**. The majority of the STAR procedures terminate at the IAF. Hence, controllers shall provide IAP clearance to arrival aircraft at the end of the STAR procedures.
- 8.2.2. Section 18.2 in AD2.22 of the Hong Kong AIP states that the **standard instrument approach of VHHH shall be ILS approach procedure**. Therefore, it is not necessary to state the type of approach expected in ATIS, and IFR arrival aircraft into VHHH are expected to use ILS approach unless the pilot requests other approach methods. Controllers shall review Sections 18 to 23 in AD2.22 of the Hong Kong AIP prior to provide arrival ATC service at VHHH.
- 8.2.3. Before issuing IAP clearance, controllers shall ensure that the aircraft is at an altitude adequate for the IAP. This altitude shall be consistent to the altitude indicated for the IAF on the IAP chart. Speed control shall also be applied if it exists.

For example,

Aircraft performing VHHH ILS RWY 07L approach shall cross **LIMES** at 4500feet or a lower altitude assigned by the ATC.

Hong Kong Virtual Area Control Centre (HKVACC) Virtual Air Traffic Simulation Network (VATSIM)

Doc No.: HKVACC-SOP004-R1 Effective: 5 AUG 2018 Subject: Hong Kong Terminal Airspace Standard Operating Procedures



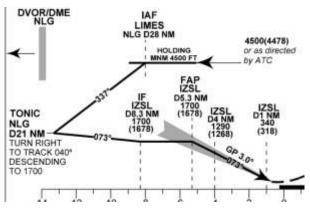


Figure 8.1: The IAF altitude for VHHH ILS07L approach is 4500ft or assigned by ATC. (Photo source: Hong Kong AIP AD2-93A)

8.2.4. TMA controllers shall provide clearance for an IAP before the aircraft reaches the IAF of such IAP.

Phraseology:

IAP Clearance:

TMA Controller: (Callsign) CLEAR (IAP number) APPROACH [ADD ADDITIONAL INFO IF NEEDED].

Examples:

VHHH_APP: AMERICAN 137, CLEAR ILS RUNWAY 25R APPROACH. VHHH_APP: AMERICAN 137, FROM LIMES VIA TONIC, CLEAR ILS RUNWAY 07L APPROACH.

- 8.2.5. Following real-world practices, when clearing VHHH ILS RWY07L/07R approach, it is necessary to add the instruction "FROM LIMES VIA TONIC" (RWY07L) or "FROM LIMES VIA STELA" (RWY07R) due to pilots often deviating from the published approach by skipping the waypoints STELA and TONIC.
- 8.2.6. For Kai Tak **RWY 13** arrival, TMA controllers shall by default assign the **IGS RWY 13** approach with **CH** as the IAF. In addition, due to concerns of potential conflict with VHHH departing and arriving traffic, it is the responsibility of the approach controller to ensure that adequate separation can be maintained. Aircraft on IGS RWY 13 approach shall **maintain 4500 feet until established on the localizer.**
- 8.2.7. Controllers shall note that the command "**REPORT ESTABLISHED ON THE LOCALIZER**" is not mandatory and shall only be used when needed.
- 8.2.8. For VMMC arrival, controllers shall refer to and be familiar with the LOA between Guangzhou FIR and Hong Kong FIR regarding the division of responsibility between Hong Kong Approach and Zhuhai Approach.



8.3. HANDOFF OF AIRCRAFT TO TOWER CONTROLLERS

- 8.3.1. For ILS approaches and VHHX IGS RWY13 approach, aircraft shall be handed off to the Tower controller once the aircraft has established on the localizer. For RNAV/RNP approaches, as a good rule of thumb, aircraft shall be handed off approximately 5nm from touchdown.
- 8.3.2. As Tower controllers do not provide radar control to IFR aircraft, handoff to Tower shall be performed by simply dropping the aircraft on the radar client (i.e. pressing the F4 button without identifying the next controller).
- 8.3.3. If missed approach is required, the tower controller shall instructor the aircraft to contact the TMA controllers again. TMA controller shall radar identify such aircraft once it has contacted the controller.



Virtual Air Traffic Simulation Network"

Subject: Hong Kong Terminal Airspace Standard Operating Procedures

APPENDIX A: REFERENCE GUIDE FOR VHHH STAR ROUTES

(Note: Refer to AD2-87 for a diagram of all STAR and transition routes)

FROM	Initial Fix	07L/R	25L/R (ILS)	25L/R (RNP)	DESCEND FIX/ALT./SPEED CONTROL
DOTMI.V511	ABBEY	ABBEY3A	ABBEY2B	ABBEY1G	MUSEL/FL130/280KIAS
(Northeast)					GUAVA/5000ft (ABBEY1G only)
ZGZU/ZSHA FIR					
ELATO.V521					
(East)					
RCAA FIR					
NOMAN.V531	BETTY	BETTY3A	BETTY2B	BETTY1G	MANGO/FL130/280KIAS
(Southeast)					GUAVA/5000ft (BETTY1G only)
RPHI FIR					
SABNO.V541					
(Southeast)					
RPHI FIR					
SABNO.V542					
(Southeast)					
RPHI FIR					
CARSO.V551					
(South)					
ZJSA FIR					
IDOSI.V561	CANTO	CANTO3A	CANTO2B	CANTO1G	CANTO/+FL130/280KIAS (CANTO3A)
(South)					MURRY/FL110-FL130 (CANTO3A)
ZJSA FIR					CANTO/280KIAS (CANTO2B)
SIKOU.V561					MURRY/FL150 (CANTO2B)
(West)					CANTO/FL130/280KIAS (CANTO1G)
ZGZU/ZJSA FIR					GUAVA/5000ft (CANTO1G)
SIERA	SIERA	SIERA7A	SIERA6B	SIERA1G	SIERA/280KIAS
(North)		SIERA7C	SIERA6D		BORDA/250KIAS (SIERA7C/6D only)
ZGZU FIR					CANTO/+FL130/280KIAS (SIERA7A/7C only)
					MURRY/FL110-FL130 (SIERA7A/7C)
					MURRY/FL150 (SIERA6B/6D)

ILS:

RWY	CAT	IAF/ALT. (Clear ILS before)	IF/ALT.	ILS FREQ.
07L	П	LIMES/4500ft or by ATC	IZSL D8.3NM/1700ft	111.100
07R			ISR D8.3NM/1700ft	109.300
25L	П	TD/8000ft	N/A	108.900
25R	&		N/A	110.900

(Reference document: Hong Kong AIP AD2-87 & AD2-98)



Doc No.: HKVACC-SOP004-R1 Effective: 5 AUG 2018 Subject: Hong Kong Terminal Airspace Standard Operating Procedures

APPENDIX B: REFERENCE GUIDE FOR VMMC STAR ROUTES

From VHHK FIR: (Beware of altitude measurement units!)

FROM	Initial Fix	34	16	DESC	END FIX/ALT./SPEED CONTROL
East	SMT	SMT4A	SMT5B	RWY34	HAZAL (IAF)/FL110
				RWY16	HAZAL/FL110
					INDUS/2700m
					MC514/2100m
					ZUH (IAF)/1800m
Southwest	CHALI	CHALI4A	CHALI5B	RWY34	CHALI/FL110
					RUNLI/9000ft
					MC611 (IAF)/6000ft
				RWY16	CHALI/FL110
					RUNLI/9000ft
					INDUS/2700m
					MC514/2100m
					ZUH (IAF)/1800m

From ZGZU FIR*: (See charts for altitude restrictions)

Initial Fix	34	16
CON	CON6A	CON9A
	CON7A	
POU	POU6A	POU9A
	POU7A	POU1A
	POU8A	
NLG	NLG5A	N/A
	NLG6A	
	NLG7A	
BIGRO	BIGRO6A	BIGRO9A
	BIGR07A	BIGRO1A

*Zhuhai Approach is responsible for these STARs. See LOA for details.

ILS RWY34: Use ILS Z unless otherwise requested by pilot

IAP	IAF/ALT	IF/ALT	ILS FREQ.
ILS Z	HAZAL/FL110	PAPA/3000ft	MCN/109.700
	MCU/2100m		
	UJ/2400m		
	R163MCU-R205CH/6000ft		

LLZ/DME RWY16: Use LLZ/DME Z unless otherwise requested by pilot

IAP	IAF/ALT	IF/ALT	LLZ FREQ.
ILS Z	ZUH/1800m	D9.0-R217 MCS/2500ft	MCS/111.700

Hong Kong Virtual Area Control Centre (HKVACC) Virtual Air Traffic Simulation Network (VATSIM)

Doc No.: HKVACC-SOP004-R1 Effective: 5 AUG 2018 Subject: Hong Kong Terminal Airspace Standard Operating Procedures



RECORD OF REVISION

DATE	REV.	REVISION CONTENT	APPROVAL
31 Jul 2018	1	Updated Diagrams	B.BROWN
		Updated Overall Content	